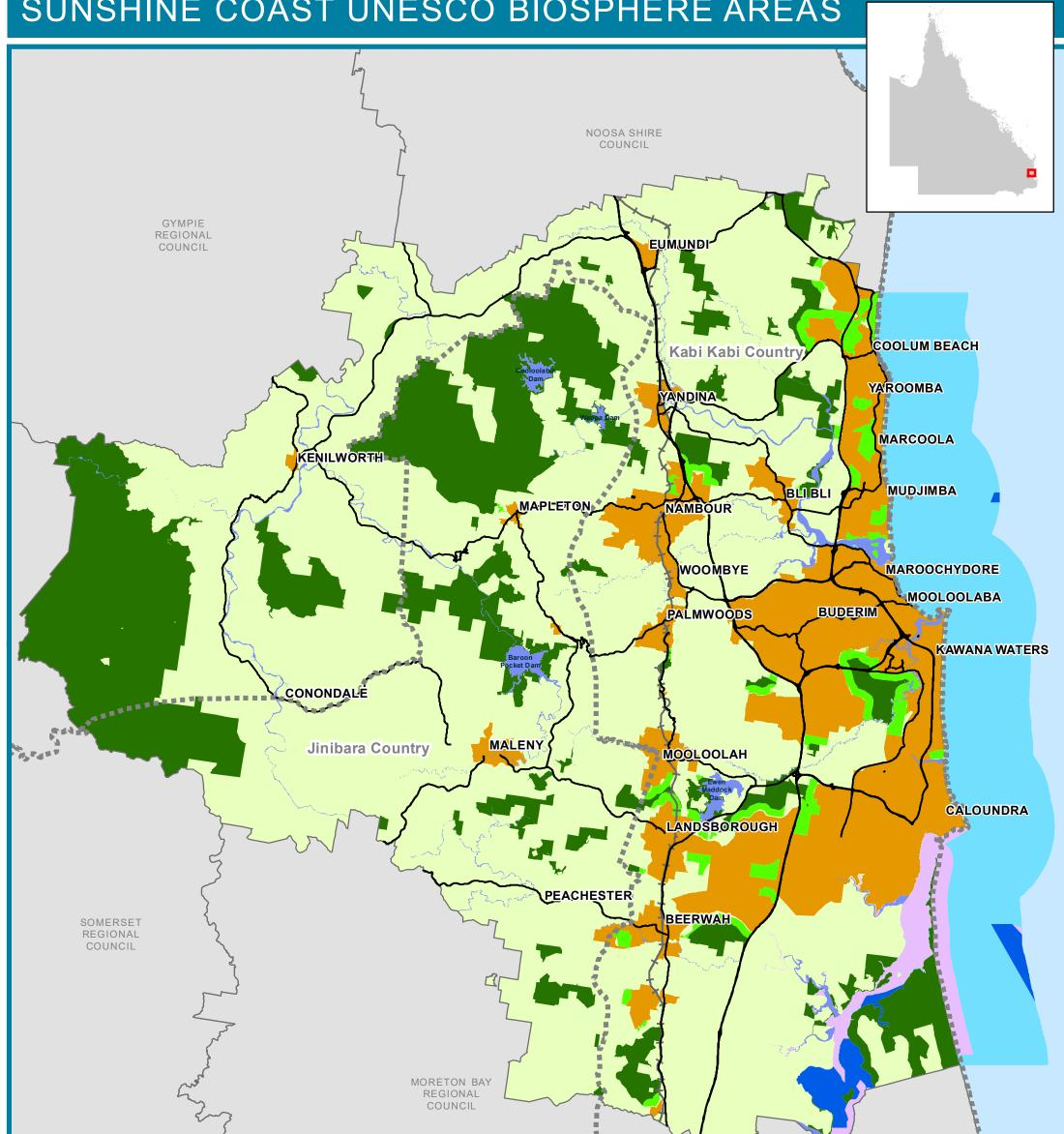
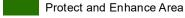
SUNSHINE COAST UNESCO BIOSPHERE AREAS





Core Area



Marine Protect and Enhance Area

Buffer Zone

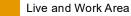
Manage and Care Area

Special Manage and Care Area

Marine Manage and Care Area

Marine Special Manage and Care Area

Transition Area



Traditional Owner country boundary

Waterbodies

Scale: 1:230,000



[e] mapping@sunshinecoast.qld.gov.au [w] www.maps.sunshinecoast.qld.gov.au [p] 07 5475 7272

Disclaimer

М

1 1 ¹ - 1 - 1 - 1

X

While every care is taken to ensure the accuracy of this product, neither the Sunshine Coast Council nor the State of Queensland makes any representations or warranties about its accuracy, reliability, completeness or suitability for any particular purpose and disclaims all responsibility and all liability (including without limitation, liability in negligence) for all expenses, losses, damages (including indirect or consequential damage) and costs that may occur as a result of the product being inaccurate or incomplete in any way or for any reason.

Date: Monday, 7 February 2022 © Crown & Council Copyright Reserved. Geocentric Datum of Australia 1994 (GDA94) A3 Created by: TC015